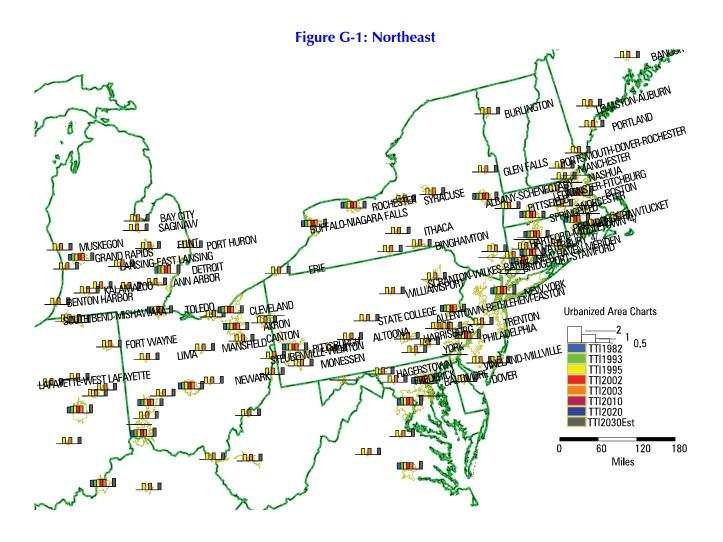
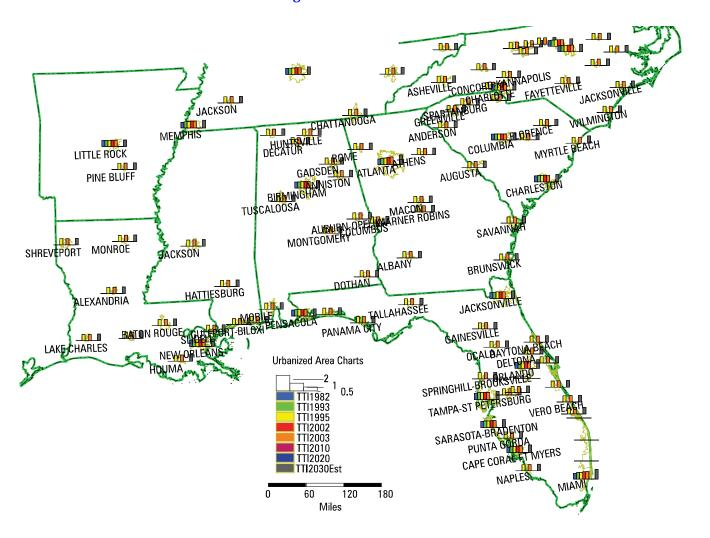
## Appendix G

## Regional Urban Area Maps of Travel Time Indices



**Figure G-2: Southeast** 



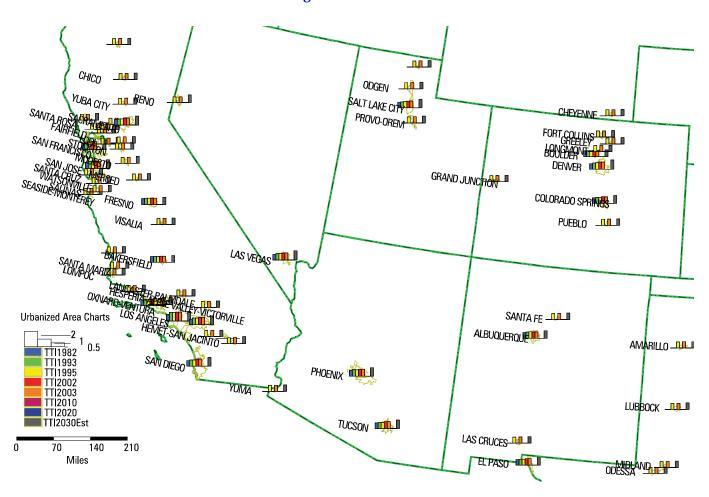
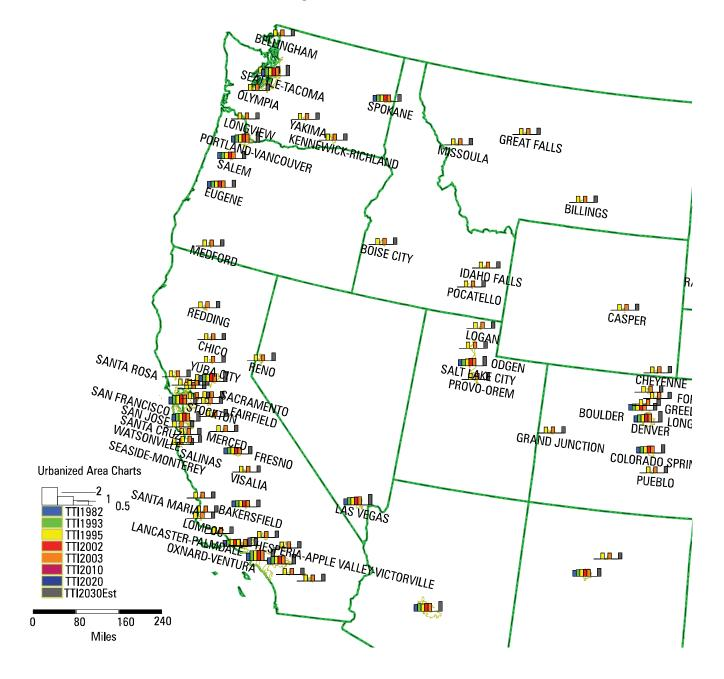
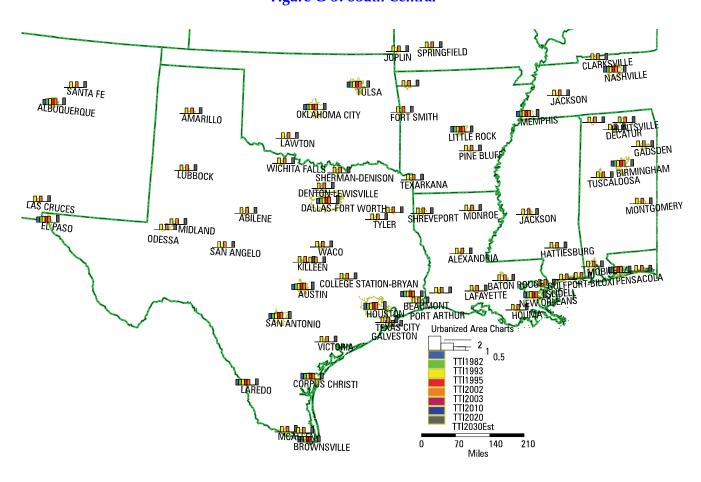


Figure G-3: Southwest

**Figure G-4: Northwest** 





**Figure G-5: South Central** 

BUFFALD NIAGARA FALLS APPOLITION BAY
OSHKOSH III
SHEBOYGAN ALBANY SCHENE ROCHESTER CROSSE SPRING INC. MERIDEN
HAVEN -MERIDEN
HEAVEN -MERIDEN
HEAVEN -MERIDEN ERIDGEFORT-STAMFORD
THEN YORK
THEN FORM
THE HEM-EASTON SALHWAY

MADISOMILMANIKEE MUSTROM

ORANIO RATIOS FUNITORI HURON

ANSING EAST MADING

RECKERATE BEACH MEHRAN AZOO ANN ARBOR

CHARLES THE BEND-MISHAWAKAOLEDO CUM ERIE WATERLOO-CEDAR FALLS REPERFECT OF CHICAGO CONTROL O MANSFIELD NTON TREVIEW STONE NAME OF THE PARTY OF THE PAR PEORING LIMA MANSFIEL

LIMA MANSFIEL

LIMA MANSFIEL

LIMA MANSFIEL

LIMA MANSFIEL

COLUMBUS

PRINGFIELD INDIANAPOLIS MAYON

TEERE HANTE

BLOOMINGTON CINCINNATI PEORIM II PARKERSBURG SPRINGFIELD CHARLOTTE SYLLE ROANONEHBURG HUNTINGT CHARLES AND HUNTHUH COLUMBIA ST. LOUIS LOUIS EXTINGTON-FAYETTE DANVILLE

KINGSPON CITY WINSHELL ON THE COLOS BORD

ASHEVILLE COLOS BORD

ANDERSON ANSWILLE OWENSBORO SPRINGFIELD CLARKSYILLE NASHVILLE KNOXVILLE JACKSON COLUMBIA GADSDEN ATLANTATHENS

GADSDEN

TUSCALOOSA 2 TTI1982 1 0.5 TTI1993 TTI1995 ANDERSON MYRTLE BEACH LITTLE ROCK AUGUSTA PINE BLUF TTI2002 TTI2003 CHARLESTON TTI2010 TTI2020 60 120 180 \_\_\_\_ الثال 19.0 \_11 

Figure G-6: Central East

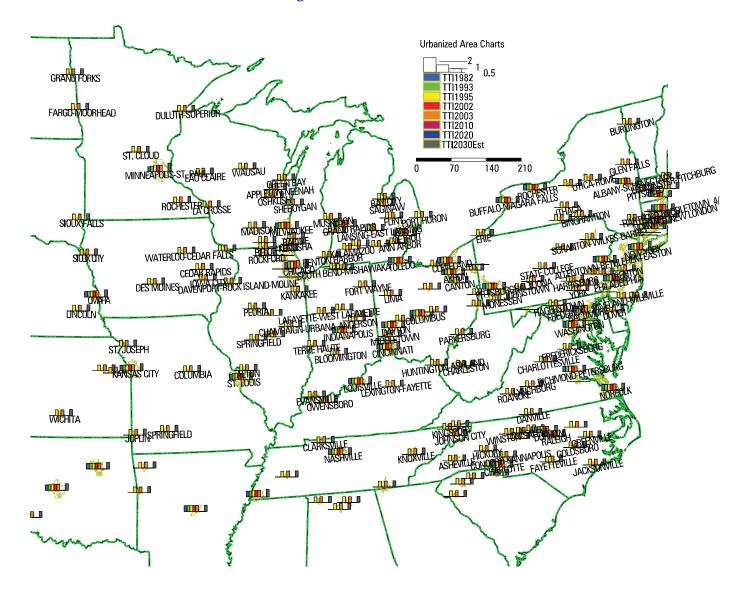


Figure G-7: North Central

Figure G-8: Alaska/Hawaii

